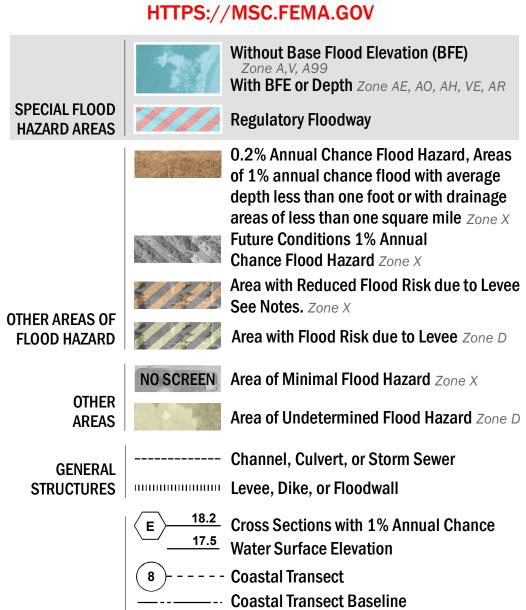


FLOOD HAZARD INFORMATION

SEE FIS REPORT FOR DETAILED LEGEND AND INDEX MAP FOR FIRM PANEL LAYOUT THE INFORMATION DEPICTED ON THIS MAP AND SUPPORTING **DOCUMENTATION ARE ALSO AVAILABLE IN DIGITAL FORMAT AT**



—- Profile Baseline

- Hydrographic Feature

Jurisdiction Boundary

**** 513 **** Base Flood Elevation Line (BFE)

Limit of Study

OTHER

FEATURES

NOTES TO USERS

For information and questions about this Flood Insurance Rate Map (FIRM), available products associated with this FIRM, including historic versions, the current map date for each FIRM panel, how to order products, or the National Flood Insurance Program (NFIP) in general, please call the FEMA Mapping and Insurance exchange at 1-877-FEMA-MAP (1-877-336-2627) or visit the FEMA Flood Map Service Center website at https://msc.fema.gov. Available products may include previously issued Letters of Map Change, a Flood Insurance Study Report, and/or digital versions of this map. Many of these products can be ordered or obtained directly from the website.

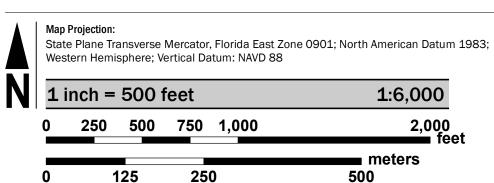
Communities annexing land on adjacent FIRM panels must obtain a current copy of the adjacent panel as well as the current FIRM Index. These may be ordered directly from the Flood Map Service Center at the number listed

For community and countywide map dates refer to the Flood Insurance Study Report for this jurisdiction.

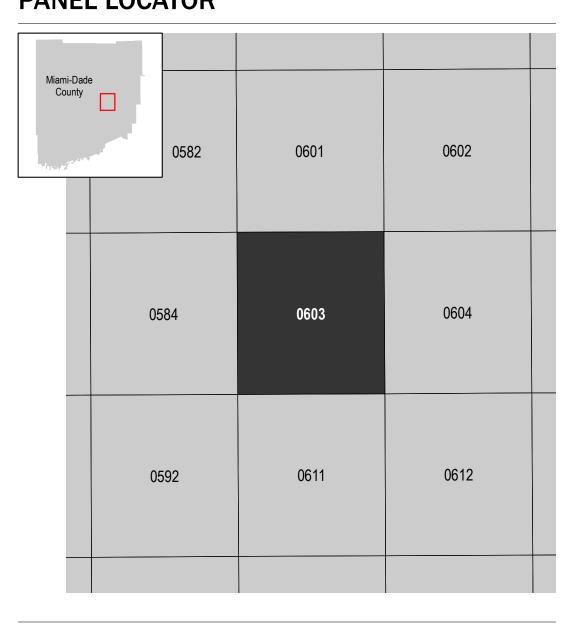
To determine if flood insurance is available in this community, contact your Insurance agent or call the National Flood Insurance Program at 1-800-638-6620.

Base map information shown on this FIRM was provided in digital format by Miami-Dade County, dated 2001, 2018 and 2019; the South Florida Water Management District, dated 2003; the U.S. Army Corps of Engineers, dated 2020; and the U.S. Department of Agriculture, dated 2020.

SCALE



PANEL LOCATOR



NATIONAL FLOOD INSURANCE PROGRAM

MIAMI-DADE COUNTY, FLORIDA and Incorporated Areas

FLOOD INSURANCE RATE MAP

PANEL 603 OF 1031

Panel Contains: COMMUNITY CUTLER BAY, TOWN OF MIAMI-DADE COUNTY

National Flood Insurance Program

FEMA

NUMBER PANEL SUFFIX 120218 120635

PRELIMINARY 2/25/2021

> **VERSION NUMBER** 2.6.3.5 MAP NUMBER 12086C0603M **MAP REVISED**